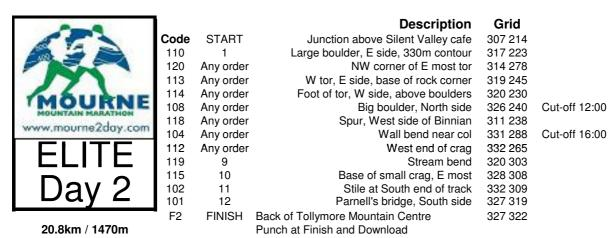


All markers to be visited in sequence (by both team members) except where stated. Wildcard can be included anywhere in your sequence including cluster. All retirements to be reported as soon as possible. Phone 07711 118035



Lowe Alpine Mourne Mountain Marathon 2013






All markers to be visited in sequence (by both team members) except where stated All retirements to be reported as soon as possible. Phone 07711 118035



Lowe Alpine Mourne Mountain Marathon 2013





		Description	Gria
Code	START	Exit from Leitrim Lodge car park	225 255
142	1	South end of crag	228 249
141	2	Top corner of enclosed clearing	224 238
129	3	Track junction	229 232
140	4	Track junction	219 222
139	5	Knoll above stream source	241 215
126	Any order	Middle track end below quarry	252 233
138	Any order	Crag foot, central	260 227
125	8	Between ponds	264 253
124	9	Stile, Deer's Meadow	270 253
131	10	Small South facing spur, top	288 244
137	11	Top of crag	300 236
121	12	Top of dam, middle	306 218
F1	FINISH	Follow tapes to finish at building	307 215

Cut-off 16:30

22.0km / 1110m

Punch and download

All markers to be visited in sequence (by both team members)
All retirements to be reported as soon as possible. Phone 07711 118035



Lowe Alpine Mourne Mountain Marathon 2013





В
Day 2

		Description	Grid	
Code	START	Junction above Silent Valley cafe	307 214	
110	1	Large boulder, E side, 330m contour	317 223	
118	Any order	Spur, West side of Binnian	311 238	
113	Any order	W tor, E side, base of rock corner	319 245	
114	Any order	Foot of tor, W side, above boulders	320 230	
108	5	Big boulder, North side	326 240	Cut-off 12:00
112	6	West end of crag	332 265	
116	Any order	Above Castles, top of wide gully, E side	345 279	
117	Any order	Stream bend	348 275	
104	9	Wall bend near col	331 288	Cut-off 16:00
111	10	Small rocky spur	326 302	
115	11	Base of small crag, E most	328 308	
102	12	Stile at South end of track	332 309	
101	13	Parnell's bridge, South side	327 319	
F2	FINISH	Back of Tollymore Mountain Centre	327 322	
		Punch at Finish and Download		-Cars

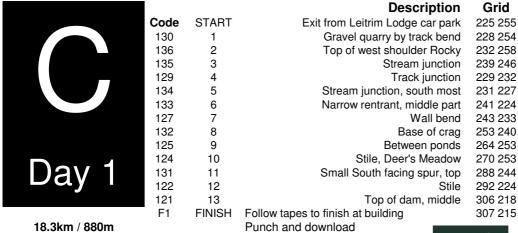
20.5km / 1220m Punch at Fi All markers to be visited in sequence (by both team members)

All retirements to be reported as soon as possible. Phone 07711 118035



Lowe Alpine Mourne Mountain Marathon 2013





All markers to be visited in sequence (by both team members)

All retirements to be reported as soon as possible. Phone 07711 118035







Lowe Alpine Mourne Mountain Marathon 2013

	1		Description	Grid	
	Code	START	Junction above Silent Valley cafe	307 214	
_	110	1	Large boulder, E side, 330m contour	317 223	
	114	2	Foot of tor, W side, above boulders	320 230	
	113	Any order	W tor, E side, base of rock corner	319 245	
	108	Any order	Big boulder, North side	326 240	Cut-off 12:00
	112	5	West end of crag	332 265	
	104	6	Wall bend near col	331 288	Cut-off 16:00
D_{2V}	111	7	Small rocky spur	326 302	
Day 2	102	8	Stile at South end of track	332 309	
,	101	9	Parnell's bridge, South side	327 319	
	F2	FINISH	Back of Tollymore Mountain Centre	327 322	
15.9km / 950m			Punch at Finish and Download	× ^.	

All markers to be visited in sequence (by both team members)

All retirements to be reported as soon as possible. Phone 07711 118035




Lowe Alpine Mourne Mountain Marathon 2013



Cut-off 16:30

www.mourne2day.com



		Description	Grid
Code	START	Exit from Leitrim Lodge car park	225 255
130	1	Gravel quarry by track bend	228 254
129	2	Track junction	229 232
128	3	Wall bend near top of Shanlieve	240 227
127	4	Wall bend	243 233
126	5	Middle track end below quarry	252 233
125	6	Between ponds	264 253
124	7	Stile, Deer's Meadow	270 253
123	8	Wall at foot of crag	284 260
122	9	Stile	292 224
121	10	Top of dam, middle	306 218
F1	FINISH	Follow tapes to finish at building	307 215
		Demands and desirate and	

16.0km / 840m

Punch and download

All markers to be visited in sequence (by both team members)
All retirements to be reported as soon as possible. Phone 07711 118035



Lowe Alpine Mourne Mountain Marathon 2013





Cut-off 16:00

Day 2	

		Description	Grid	
Code	START	Junction above Silent Valley cafe	307 214	
110	1	Large boulder, E side, 330m contour	317 223	
109	2	Stile	322 233	
108	3	Big boulder, North side	326 240	Cut-off 12:00
107	4	Corner of forest	334 242	
106	5	Track stream junction, by 345m contour	341 271	
105	6	Track at col (Brandy Pad)	341 279	
104	7	Wall bend near col	331 288	Cut-off 16:00
103	8	Wall bend	336 301	
102	9	Stile at South end of track	332 309	
101	10	Parnell's bridge, South side	327 319	
F2	FINISH	Back of Tollymore Mountain Centre	327 322	
		Punch at Finish and Download		- Total

14.6km / 910m

All markers to be visited in sequence (by both team members)

All retirements to be reported as soon as possible. Phone 07711 118035



Lowe Alpine Mourne Mountain Marathon 2013

